THE COUNCIL OF THE BOROUGH OF MILTON KEYNES (THE COUNCIL OF THE BOROUGH OF MILTON KEYNES (CENTRAL MILTON KEYNES) (ON-STREET STANDARD RATE PAY AND DISPLAY AND PAY BY MOBILE PHONE PARKING PLACES AND VARIOUS PERMITS) ORDER 2002) VARIATION ORDER 2012

The Council of the Borough of Milton Keynes ("the Council") in exercise of the powers of the said Council under Sections 45, 46, 49, 53 and Part IV of Schedule 9 of the Road Traffic Regulation Act 1984 ("the Act of 1984") and of all other enabling powers and after consultation with the chief officer of police in accordance with Part III of Schedule 9 hereby makes the following Order:-

<u>PART 1</u>

MPLEMENTATION AND CITATION

- 1. This Order shall come into operation on 10 May 2012 and may be cited as "The Council of the Borough of Milton Keynes (The Council of the Borough of Milton Keynes (Central Milton Keynes) (On-Street Standard Rate Pay & Display and Pay by Mobile Phone and Parking Places and Various Permits) Order 2002) Variation Order 2012".
- 2. Any reference in this Order to any enactment shall be construed as a reference to that enactment as amended by any subsequent enactment.
- 3. Any plans annexed to this Order identify the lengths of roads subject to this Order, provided that where there is any inconsistency between the plans and the Articles it is the wording of the Articles which shall prevail.
- 4. Any plans annexed to this Order are hereby annexed to The Council of the Borough of Milton Keynes (Central Milton Keynes) (On-Street Standard Rate Pay and Display and Pay by Mobile Phone Parking Places and Various Permits) Order 2002 and form part of the Order.
- 5. Without prejudice to the validity of anything done or to any liability incurred in respect of any act or omission before the coming into effect of this Order any provisions of any Orders mentioned in Part 3 hereto are hereby revoked to the extent stated in that Part.

<u>PART 2</u>

VARIATIONS

- 6. The Council of the Borough of Milton Keynes (Central Milton Keynes) (On-Street Standard Rate Pay and Display and Pay by Mobile Phone Parking Places and Various Permits) Order 2002 ("The Principal Order") is varied as provided by the following provisions of this Order:-
- 7. Item PS2d in Schedule 1 of The Principal Order is revoked and replaced by the following:-

WITAN GATE EAST

THE NORTH-EAST VEHICULAR ACCESSWAY – NORTH-EAST SIDE PS2d From its junction with North Row continuing for a distance of approximately 28.5 metres in a south-easterly direction

8. The following items are inserted into Schedule 1 of The Principal Order:-

AVEBURY BOULEVARD

THE NORTH-WEST VEHICULAR ACCESSWAY - NORTH-WEST SIDE

- PS99a From Lower Tenth Street to the porte cochere situated south-west of Secklow Gate
- PS99b From the porte cochere situated south-west of Secklow Gate to Secklow Gate

THE NORTH-WEST VEHICULAR ACCESSWAY – SOUTH-EAST SIDE

- PS99c From Lower Tenth Street to the porte cochere situated south-west of Secklow Gate
- PS99d From the porte cochere situated south-west of Secklow Gate to Secklow Gate

SECKLOW GATE WEST

THE NORTH-EAST VEHICULAR ACCESSWAY – NORTH-EAST SIDE

PS100a Between the access road from Secklow Gate (between Midsummer Boulevard and Avebury Boulevard) and Avebury Boulevard

THE NORTH-EAST VEHICULAR ACCESSWAY – SOUTH-WEST SIDE

PS100b Between the access road from Secklow Gate (between Midsummer Boulevard and Avebury Boulevard) and Avebury Boulevard

THE SOUTH-WEST VEHICULAR ACCESSWAY – NORTH-EAST SIDE

PS100c Between the access road from Secklow Gate (between Midsummer Boulevard and Avebury Boulevard) and Avebury Boulevard

THE SOUTH-WEST VEHICULAR ACCESSWAY – SOUTH-WEST SIDE

PS100d Between the access road from Secklow Gate (between Midsummer Boulevard and Avebury Boulevard) and Avebury Boulevard

SILBURY BOULEVARD

THE NORTH-WEST VEHICULAR ACCESSWAY - NORTH-WEST SIDE

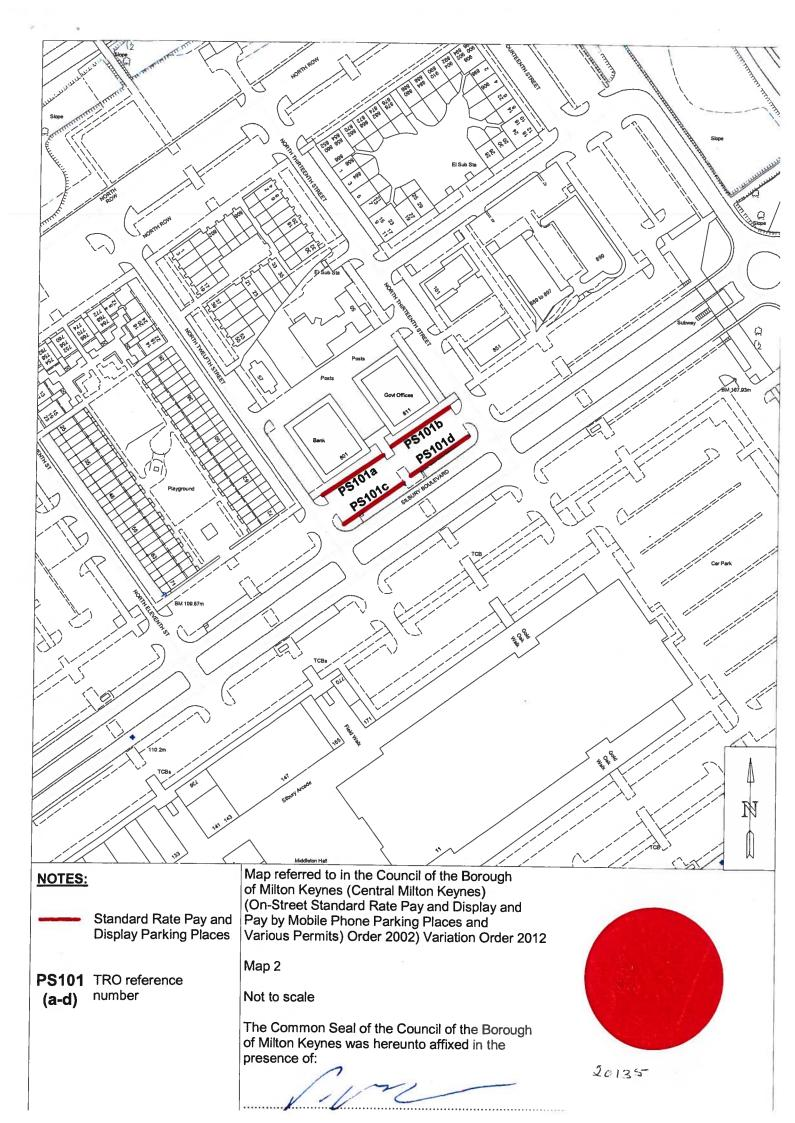
- PS101a From North Twelfth Street to the porte cochere situated south-west of North Thirteenth Street
- PS101b From the porte cochere situated south-west of North Thirteenth Street to North Thirteenth Street

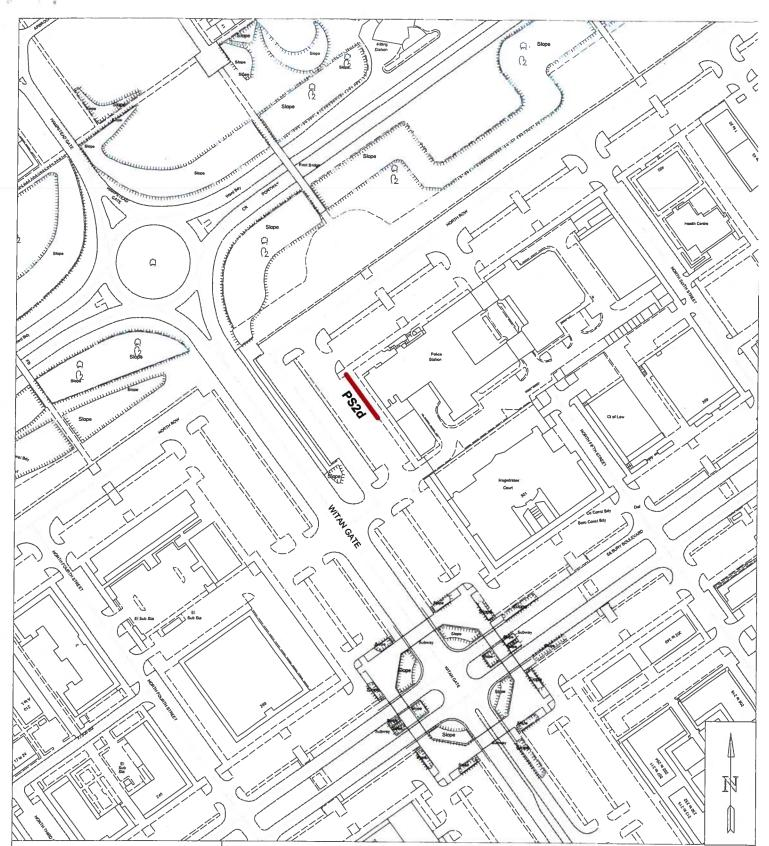
THE NORTH-WEST VEHICULAR ACCESSWAY – SOUTH-EAST SIDE

- PS101c From North Twelfth Street to the porte cochere situated south-west of North Thirteenth Street
- PS101d From the porte cochere situated south-west of North Thirteenth Street




		A A A A A A A A A A A A A A A A A A A	
NOTES:		Map referred to in the Council of the Borough of Milton Keynes (Central Milton Keynes)	
-	Standard Rate Pay and Display Parking Places	(On-Street Standard Rate Pay and Display and Pay by Mobile Phone Parking Places and Various Permits) Order 2002) Variation Order 2012	
PS99	TRO reference	Map 1	
(a-d)	number	Not to scale	
PS100 (a-d)		The Common Seal of the Council of the Borough of Milton Keynes was hereunto affixed in the presence of:	
		Vilia	20135





NOTES:



PS2d TRO reference numbers

Map referred to in the Council of the Borough of Milton Keynes (Central Milton Keynes) (On-Street Standard Rate Pay and Display and Pay by Mobile Phone Parking Places and Various Permits) Order 2002) Variation Order 2012

Map 3

Not to scale

The Common Seal of the Council of the Borough of Milton Keynes was hereunto affixed in the presence of:

n .--

to North Thirteenth Street

<u> PART 3</u>

REVOCATIONS

9. The following Order is HEREBY REVOKED to the extent stated below;

THE COUNCIL OF THE BOROUGH OF MILTON KEYNES (CENTRAL MILTON KEYNES) (ON-STREET STANDARD RATE PAY AND DISPLAY AND PAY BY MOBILE PHONE PARKING PLACES AND VARIOUS PERMITS) ORDER 2002

Item PS98a, IS HEREBY REVOKED IN ITS ENTIRETY from Schedule 1

THE COMMON SEAL of the **COUNCIL OF THE BOROUGH OF MILTON KEYNES** was hereunto affixed this quantum day of May 2012 in the presence of :-

ASSISTANT DIRECTOR – LAW & GOVERNANCE



20135